

National Report: Australia

For SCAGI, July 2020 Ursula Harris





Australian Government

Department of Agriculture, Water and the Environment
Australian Antarctic Division

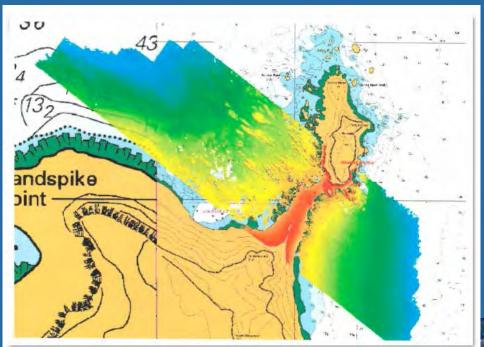






20 years strategic plan identified the need for an *Enhanced* mapping and charting program

A five year plan is in circulation, which will turn into workplans



Recent Hydrographic Surveying

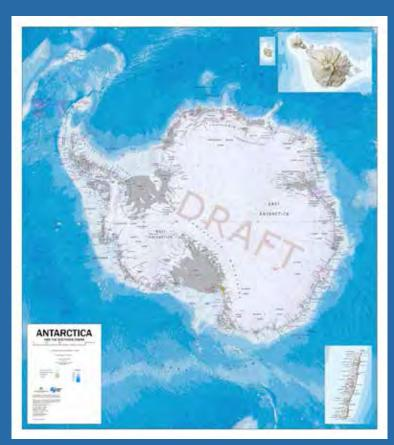
- Laser Airborne Depth Sounder at Macquarie Island (e.g. left map)
- Shallow water bathymetry at our stations
- t AMERICANIC

- Surveys are part of preparations for RSV Nuyina and her barges
- Preparations for handling data RSV *Nuyina*, including from two multibeam systems



Mapping

- New Mapping Officer
- New editions of our 1:10 million and 1:20 million maps of Antarctica. Current in draft
- We've considered the principles outlined in our draft paper "International Principles and Procedures for Antarctic Place Names" for our maps



1:10 million map of Antarctica



Place Names

- A contributor to the SCAGI
 Working Group on Place Names
- Our place names committee is supportive of the proposed new principles for place naming
- Six new Australian names
- Continue to work with the Italians who maintain SCAR gazetteer content, while we manage the site and bulk uploads.



https://data.aad.gov.au/aadc/gaz/scar/batch_instructions.cfm



Satellite Imagery

- We purchase imagery for projects. For example:
- Three ortho-ready swaths of WorldView-3 imagery


 \downarrow

 Orthorectified, mosaicked and pan-sharpened using our DEM which was extended using REMA data

 \downarrow

 Used for environmental reporting for the proposed Davis Aerodrome Project

Vestfold Hills



© DigitalGlobe, Inc., All Rights Reserved







FOLLOW US @AusAntarctic













SCAR Map Catalogue Report

July 2020 Ursula Harris





Australian Government

Department of Agriculture, Water and the Environment
Australian Antarctic Division



Map 15293: Antarctic Peninsula and Weddell Sea

Map details

Map Number

15293

Title Antarctic Peninsula and Weddell Sea

Edition 3

Previous edition

[Previous edition : 1]

Scale 1:3 000 000

Publication

20

Publisher British Antarctic Survey (United Kingcom)

Spatial (-82,0000° -60,0000°), (0,0000° -60,0000°), (0,0000°

-85.0000

(-82.0000° -85.0000°)

Projection Polar Stereographic

Physical

110 x 84 cm

This is side A of a double-sided map. A map of 'Graham Land and South Sketland Islands' (Map Number 15294) is on the

Notes reverse. More information can be found a

https://www.bas.ac.uk/data/our-data/maps/topographic-

maps/antarctic-peninsula-and-weddell-sea-graham-land-and-

south-shetland-islands/

Reference BAS (Misc) 13A

Antarctic Peninsula , Ronne Ice Shelf , Larsen Ice Shelf ,

Weddell Sea , Topographic

Preview



Map extent





- Laura from BAS updated 15 UK maps
- The entry includes where to find out more information which includes a link to order a map

Map 14495: Australia to Antarctica

Map details

Map Number

14495

Title Australia to Antarctica

Edition

Scale 1:68 000 000

Publication

October 2015

Publisher Australian Antarctic Division (Australia)

Spatial (36.5833° -43.5833°) , (175.7500° -43.5833°) , (175.7500°

-77 2333

(38.5833° -77.2333°)

Projection Azimuthal Equidistant

Physical

6.1 x 10.cm

Map produced for an article about the 2015/16 marine science

Notes voyage of the Australian Antarctic program in issue 29 of the

Australian Antarctic Magazine.

Keywords Kerguelen Plateau K Axis , Topographic

Downloads

This is a digital map available for downloading.

1. A print file (PDF)

Preview



Map extent





- Australia has completed scanning all Australian maps in their collection and made them available to download
- •2,291 Australian maps are available digitally

https://data.aad.gov.au/aadc/mapcat/





Search and save

Output Format	CSV	~
---------------	-----	---